

Dufferin Corners Toronto, ON

Leasing Manager Maia Mehmeti maia.mehmeti@fcr.ca 647.203.0820 FCR Leasing fcr.ca leasing@fcr.ca 403.257.6888



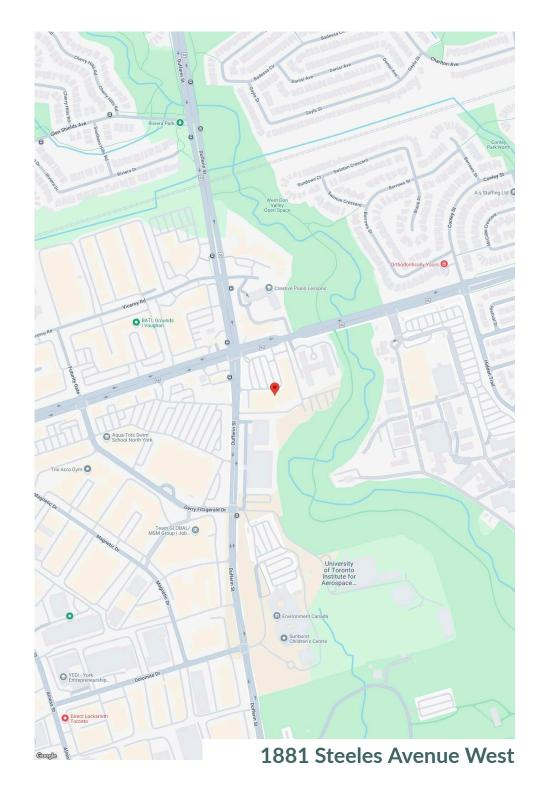
Dufferin Corners Toronto, ON

sf: 73,860

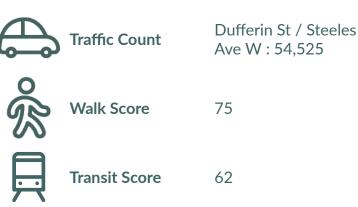
Dufferin Corners is located at the busy intersection of Steeles Ave W and Dufferin St. This vibrant, high-density neighbourhood is close to Highway 407, G. Ross Lord Park, and several schools, parks, and trails.

The centre sees heavy traffic and is easily accessible by York Region Transit and the nearby York University TTC subway station. It's a key retail hub for the community, anchored by Shoppers Drug Mart, TD Bank, RBC, and other popular stores.

Availability: 429 - 4,529 sf



Dufferin Corners Demographics



Ave W : 54,525



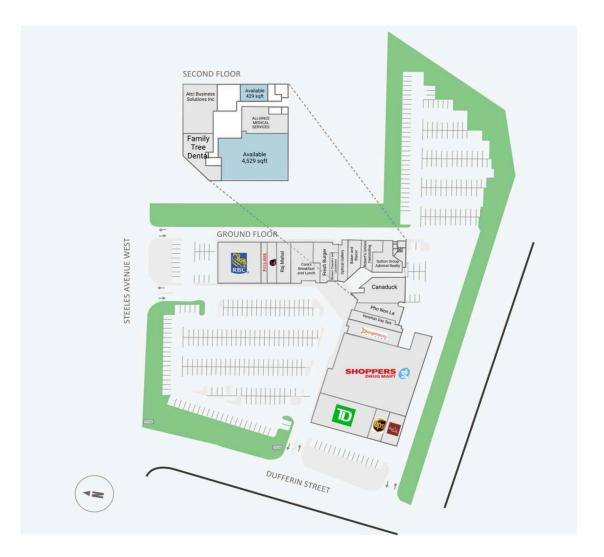
1km 3km 5km Household Income \$134,802 \$112,477 \$109,982 Households 2,287 32,195 100,781 222 Population 6,448 88,193 265,561



Dufferin Corners

1881 Steeles Avenue West

Site Plan





Dufferin Corners

1881 Steeles Avenue West

Site Plan

Current Tenants

The UPS Store Thai Room **TD** Canada Trust Shoppers Drug Mart **Orange Theory Fitness** Venetian Day Spa Pho Non La Canaduck Sutton Group Admiral Realty **Robert's Unisex** Hairstyling Baker and Blazer **Optical Gallery**

Modern Cleaners and Launderers Fresh Burger Cora's Breakfast and Lunch Raj Mahal **KUNG FU TEA** Pizza Nova **RBC** Royal Bank Family Tree Dental Atci Business Solutions Inc Hyde Engineering **ALLIANCE MEDICAL** SERVICES

Current Availability

4,529 sf 429 sf

Contact



Maia Mehmeti Leasing Manager maia.mehmeti@fcr.ca 647.203.0820

20650-A02203A

20650-A02207A

SHOPPERS







PIZZA NOVA